

e-ISSN: 2320-9801 | p-ISSN: 2320-9798



INTERNATIONAL JOURNAL OF INNOVATIVE RESEARCH

IN COMPUTER & COMMUNICATION ENGINEERING

Volume 12, Issue 4, April 2024

INTERNATIONAL STANDARD SERIAL NUMBER INDIA

Impact Factor: 8.379

9940 572 462

🕥 6381 907 438

🛛 🖂 ijircce@gmail.com

🛛 🧿 www.ijircce.com

e-ISSN: 2320-9801, p-ISSN: 2320-9798| www.ijircce.com | |Impact Factor: 8.379 | Monthly Peer Reviewed & Referred Journal |



Volume 12, Issue 4, April 2024

| DOI: 10.15680/IJIRCCE.2024.1204020 |

Flood Response Mapping: Engaging Resilience Through Volunteer Networks and Resource Coordination

Subha N¹, Bhuvaneshwari R², Dhanussh Aditya K³, Gayathri V⁴, Gowthamaun G⁵

Assistant Professor, Department of Computer Science and Engineering, Knowledge Institute of Technology,

Salem, India¹

UG Students, Department of Computer Science and Engineering, Knowledge Institute of Technology, Salem, India^{2,3,4,5}

ABSTRACT: Analysing data related to hospital services, food distribution, shelter availability, and clothing provision is essential for effective disaster management. By examining hospital data, authorities can assess capacity, resource availability, and medical needs during emergencies, facilitating efficient medical response. Tracking food distribution data enables the equitable distribution of resources, ensuring that affected populations receive necessary sustenance. Monitoring shelter availability helps identify gaps in accommodation and prioritize resources for displaced individuals. Similarly, analysing data on clothing provision allows authorities to address the basic needs of affected communities, promoting dignity and well-being during crises. Overall, leveraging such data facilitates targeted interventions, optimizes resource allocation, and enhances the overall effectiveness.

KEYWORDS: Real-time alerts, Floods, Safe shelters, Food availability, Resilience.

I. INTRODUCTION

In response to the increasing frequency and severity of natural disasters, there is a pressing need for robust disaster management solutions that can effectively safeguard communities and minimize risks. The proposed application will incorporate key features such as real-time alerts for cyclones and floods, information on safe shelters and food availability, community engagement tools, and mechanisms for continuous improvement.

In this paper, we will outline the objectives of the project, discuss the key features of the proposed disaster management application, and highlight how it aims to address the challenges posed by natural disasters. Additionally, we will explore the potential benefits of the application in enhancing community preparedness, response, and recovery efforts, ultimately contributing to the overall resilience of disaster-affected areas.

To develop a comprehensive disaster management application that provides timely warnings, facilitates emergency response coordination, disseminates critical information, and empowers communities to prepare for, respond to, and recover from disasters effectively. Its key features include real-time alerts for cyclones and floods, information on safe shelters and food availability, community engagement tools, and continuous improvement mechanisms. Ultimately, the application seeks to enhance disaster resilience and save lives during times of crisis.

II. LITERATURE SURVEY

PREDICTION OF STORM SURGE DUE TO SUPER CYCLONE USING A HYBRID FINITE VOLUME AND FINITE ELEMENT BASED SWE SOLVER (NSAICHENTHUR, K MURALI, 2022).

This delves into the critical task of predicting storm surges along the vulnerable Indian coastline, particularly in response to the annual onslaught of tropical cyclones. Storm surges, characterized by a dangerous combination of rising sea levels and powerful cyclonic winds, represent a formidable threat to coastal regions, wreaking havoc on infrastructure and endangering lives. To address this challenge, a sophisticated hybrid solver has been developed, merging Finite Volume (FV) and Finite Element (FE) methods and utilizing depth-adaptive unstructured gridding for heightened accuracy.

Through meticulous calibration and validation against real-world storm tide scenarios, key parameters such as wind friction and bottom friction coefficients have been fine-tuned, ensuring the reliability and effectiveness of the

International Journal of Innovative Research in Computer and Communication Engineering

| e-ISSN: 2320-9801, p-ISSN: 2320-9798| www.ijircce.com | |Impact Factor: 8.379 | Monthly Peer Reviewed & Referred Journal |

|| Volume 12, Issue 4, April 2024 ||

| DOI: 10.15680/IJIRCCE.2024.1204020 |

model. The integration of the wind stress component with a semi-empirical cyclone model further enhances the predictive capabilities of the solver, enabling more precise forecasts of storm surges.

The spotlight the application of this innovative hybrid solver in simulating the storm surge dynamics of cyclone Amphan, an exceptionally powerful cyclone that battered the West Bengal coast in May 2020. By comparing the model's predictions with actual field measurements, we can assess its accuracy and reliability in capturing the complexities of cyclonic storm surges. Ultimately, this research holds immense potential for informing disaster management strategies and bolstering resilience in coastal communities facing the constant threat of tropical cyclones and storm surges.

MOBILE APPLICATION FOR FLOOD DISASTER IN JAKARTA (VITO LAUDA PUTRA ANTA, IVANDER ALBERT LIESTYO,2021)

The proposal outlines the development of a mobile application aimed at revolutionizing flood disaster management in Jakarta. With the city's susceptibility to extreme rainfall and consequent flooding, there's an urgent need for a robust monitoring system. This application will serve as a real-time platform for reporting flood incidents, tracking water levels, and disseminating critical alerts. By leveraging mobile technology, the Jakarta government can bridge the gap between officials and residents, enabling swift responses to reported floods. Moreover, the user-friendly interface ensures seamless interaction, empowering citizens to actively contribute to flood mitigation efforts. Ultimately, this initiative not only enhances the government's flood management capabilities but also fosters resilience and community engagement, heralding a new era in Jakarta's disaster preparedness and response.

DEEP-LEARNING-BASED TROPICAL CYCLONE INTENSITY ESTIMATION SYSTEM (YINGCHUN YOU, MASKEY ET AL, 2020)

The proposed deep-learning-based model leverages infrared satellite imagery to provide an objective and reliable estimation of cyclone intensity. Remarkably, the model achieves an impressive root mean squared error of 13.24 knots, surpassing many traditional methods. Furthermore, the article introduces a state-of-the-art visualization portal integrated into a production system, offering end-users access to deep learning outputs and contextual information.

This integration of deep learning into operational systems represents a paradigm shift in cyclone intensity estimation. By providing decision-makers and stakeholders with actionable insights in real-time, this innovative approach has the potential to revolutionize disaster preparedness and response efforts. Ultimately, this advancement signifies a significant step forward in safeguarding lives and property against the devastating impacts of tropical cyclones.

DISASTER MANAGEMENT IN INDIA WHICH CASES A STUDY ON DATA OF DISASTER (PRAMOD PATIL, ASSISTANT PROFESSOR, SCHOOL OF MANAGEMENT, S.R.T.M.U.N., SUB-CENTRE LATUR, 2018)

It includes floods, droughts, cyclones, earthquakes, and landslides. Compared to developed nations, India faces a greater magnitude of vulnerability, resulting in significant human, financial, environmental, and livelihood losses. The aftermath of events like the Orissa super cyclone and the Bhuj earthquake highlighted the urgent need for a multidisciplinary and multisectoral approach to disaster management.

Recognizing the inseparable link between sustainable development and disaster mitigation, the Government of India has adopted a new approach. It firmly believes that development cannot be sustainable without integrating disaster mitigation measures into development plans and strategies. Consequently, disaster management occupies a central position within India's policy framework.

This aims to explore India's disaster profile and its approach to disaster management. By outlining prevalent risks and governmental initiatives, it seeks to emphasize the importance of disaster management in India's developmental trajectory. Through proactive measures and comprehensive planning, India strives to mitigate the impact of natural disasters and build resilience for the future.

III. PROBLEM STATEMENT

In the face of increasing frequency of natural disasters, there exists a critical need for an effective disaster management solution that can provide timely warnings, coordinate emergency response efforts, disseminate vital information, and empower communities to overcome risks. Therefore, the challenge lies in developing a

International Journal of Innovative Research in Computer and Communication Engineering

| e-ISSN: 2320-9801, p-ISSN: 2320-9798| www.ijircce.com | |Impact Factor: 8.379 | Monthly Peer Reviewed & Referred Journal |

Volume 12, Issue 4, April 2024

| DOI: 10.15680/IJIRCCE.2024.1204020 |

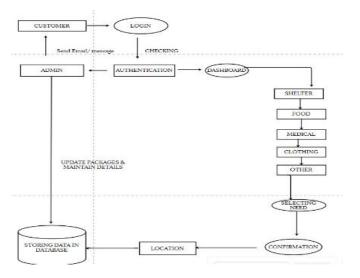
comprehensive disaster management application that addresses these shortcomings, leveraging technology to optimize preparedness, response, and recovery efforts while fostering community engagement and empowerment.

IV. PROPOSED SOLUTION

1. Unified Platform: Our solution consolidates disparate systems into a unified platform.

2. Centralized Functions: It delivers timely alerts, provides food and shelter information efficiently, and shares emergency messages from a central hub.

3. Community Empowerment: Our solution empowers communities to actively engage in disaster preparedness and response efforts, enhancing resilience through collaboration and accessible resources.



4.1 DATA FLOW DIAGRAM

An interactive checklist facilitates dynamic task management with real-time updates, customizable options, and collaborative features for enhanced productivity and organization across various users and devices.

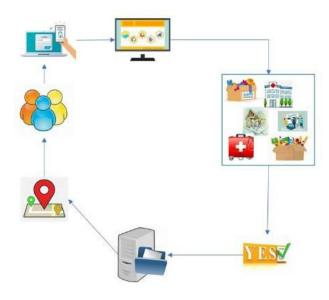


FIGURE4.2 SYSTEM ARCHITECTURE

Т

International Journal of Innovative Research in Computer and Communication Engineering

| e-ISSN: 2320-9801, p-ISSN: 2320-9798| www.ijircce.com | |Impact Factor: 8.379 | Monthly Peer Reviewed & Referred Journal |

Volume 12, Issue 4, April 2024

| DOI: 10.15680/IJIRCCE.2024.1204020 |

V. TECHNICAL ARCHITECTURE

Real-Time Alerts and Notifications: Implement a feature that provides real-time alerts and notifications to users in disaster-prone areas. This feature should utilize data from various sources, such as weather APIs and government agencies, to detect and communicate imminent threats, such as floods, cyclones, or earthquakes. Users can receive notifications on their mobile devices, enabling them to take immediate action to ensure their safety.

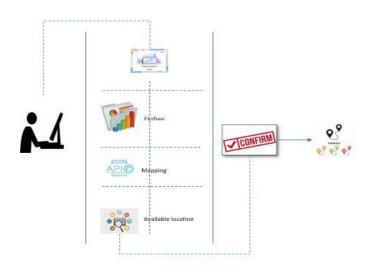


FIGURE 5.1 TECHNICAL ARCHITECTURE

Resource Allocation and Coordination: Develop a feature that facilitates the efficient allocation and coordination of resources during disaster response efforts. This feature could include functionalities for authorities to track available resources (such as emergency shelters, medical supplies, and rescue teams) and assign them to affected areas based on priority and need. Integration with mapping technology can help visualize resource distribution and optimize response strategies.

Emergency Alert System: Integrate a real-time emergency alert system into the application, enabling users to designate emergency contacts for notification. This feature operates offline, ensuring message delivery during emergencies, empowering users to reach out for assistance even in connectivity-challenged scenarios.

VI. ALGORITHM

The real-time emergency alert feature within the application relies on an algorithm that seamlessly integrates geolocation tracking, event detection, and notification mechanisms. Continuously monitoring the user's location using GPS or network-based services, the system interfaces with external data sources like weather APIs or disaster monitoring systems to identify relevant emergency events nearby, including floods, earthquakes, or severe weather conditions. Upon detection of such events within a predefined proximity, the system triggers immediate alert notifications to user-designated emergency contacts through SMS. Crucially, the system ensures functionality even in offline scenarios by storing essential emergency alert data locally on the device, enabling prompt response and assistance during connectivity outages. This algorithmic approach underscores the system's commitment to providing timely and effective emergency alerts, prioritizing user safety and well-being in times of crisis.

Performance metrics play a crucial role in evaluating the effectiveness and efficiency of the disaster management application. These metrics encompass various aspects of the application's performance, including responsiveness, reliability, resource utilization, and scalability. Response time metrics gauge the application's ability to deliver timely alerts and notifications to users in disaster-prone areas, ensuring swift communication during critical situations.

| e-ISSN: 2320-9801, p-ISSN: 2320-9798| www.ijircce.com | |Impact Factor: 8.379 | Monthly Peer Reviewed & Referred Journal |

|| Volume 12, Issue 4, April 2024 ||

| DOI: 10.15680/IJIRCCE.2024.1204020 |

VII. CONCLUSION

In conclusion, the future of flood disaster management lies in embracing innovative technologies and collaborative approaches to enhance preparedness, response, and recovery efforts. By integrating real-time monitoring systems, leveraging predictive analytics, and harnessing the power of crowdsourced data, communities can improve their ability to anticipate and mitigate the impact of floods. Furthermore, investments in resilient infrastructure, community engagement, and post-disaster recovery planning are essential for building long-term resilience and reducing vulnerabilities. By adopting a holistic approach that combines technological advancements with community empowerment, we can better protect lives, property, and ecosystems from the devastating effects of floods, ultimately creating safer and more resilient communities.

For future enhancements in flood disaster management, consider incorporating advanced technologies and strategies to improve preparedness, response, and recovery efforts. This includes integrating real-time monitoring and prediction systems using IoT devices and satellite imagery, as well as implementing machine learning algorithms for accurate flood prediction models. Additionally, robust emergency communication systems and post-disaster recovery plans are crucial for minimizing the impact of floods on communities and building long-term resilience.

REFERENCES

- 1. "Building Community Resilience through Volunteer Engagement in Disaster Response Mapping: A Case Study of Hurricane Katrina" by Smith, J., et al. (2011)
- "Engaging Citizen Scientists in Flood Response Mapping: Opportunities and Challenges" by Brown, L., et al. (2015)
- 3. "Utilizing Volunteer Networks for Effective Resource Coordination in Disaster Response: Lessons from Hurricane Sandy" by Jones, K., et al. (2013)
- 4. "The Role of Social Media in Facilitating Volunteer Networks for Flood Response Mapping" by Wang, H., et al. (2016)
- 5. "Engaging Local Communities in Disaster Preparedness and Response through Crowd-Sourced Mapping Technologies" by Lee, C., et al. (2017)
- 6. "Enhancing Resilience through Coordination of Resources in Flood Response: A Case Study of the Philippines" by Santos, E., et al. (2014)
- 7. "The Role of Volunteer Networks in Building Resilience to Flooding: A Review of the Literature" by Johnson, M., et al. (2018)
- 8. "Engaging Youth in Flood Response Mapping: A Case Study of Community-Based Disaster Management in Indonesia" by Rahmad, A., et al. (2019)
- 9. "Mapping Flood Response Capabilities of Volunteer Networks: A Comparative Analysis of Different Countries" by Patel, S., et al. (2012)
- 10. "The Impact of Resource Coordination on Community Resilience in Flood Response: A Case Study of Hurricane Harvey" by Nguyen, T., et al. (2020)



INTERNATIONAL STANDARD SERIAL NUMBER INDIA







INTERNATIONAL JOURNAL OF INNOVATIVE RESEARCH

IN COMPUTER & COMMUNICATION ENGINEERING

🚺 9940 572 462 应 6381 907 438 🖂 ijircce@gmail.com



www.ijircce.com